Towards a Unified Model of Outdoor and Indoor Spaces

Sari Haj Hussein, Hua Lu, Torben Bach Pedersen

Department of Computer Science Aalborg University

2012-11-07

▲ロ ▶ ▲周 ▶ ▲ 国 ▶ ▲ 国 ▶ ● の Q @

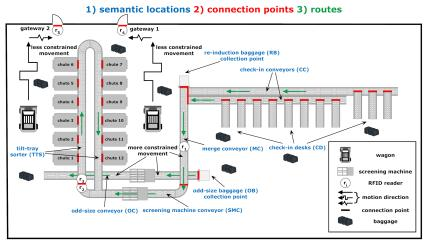






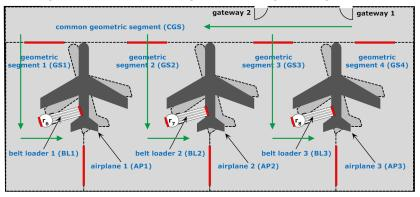
a unified oi-space model

▲□▶▲圖▶▲≣▶▲≣▶ ▲■ のへの



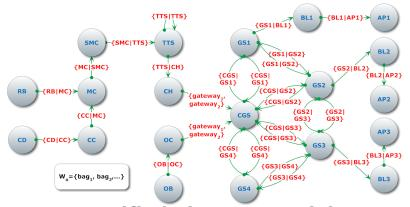
hall space plan

1) semantic locations 2) connection points 3) routes



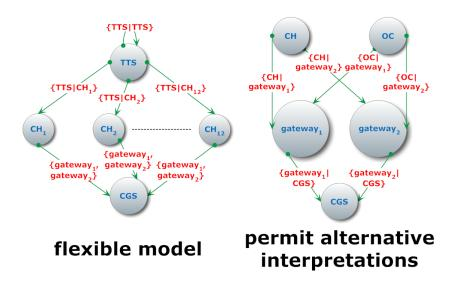
apron space plan

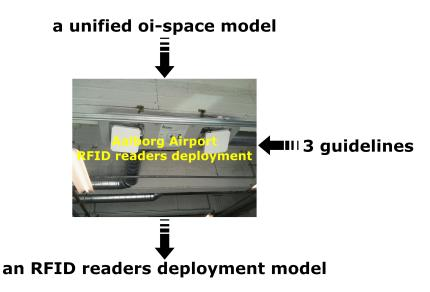
▲□▶▲□▶▲≡▶▲≡▶ ≡ めぬぐ



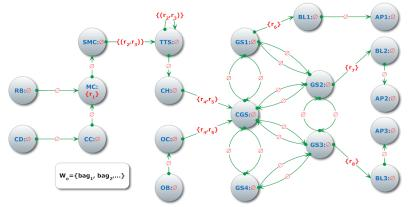
1) semantic locations 2) connection points 3) routes

a unified oi-space model





1) semantic locations 2) readers positioning 3) routes



an RFID readers deployment model

Thank You!